

Bill No. 079

BY-LAW NUMBER 2014-

A By-law of The Corporation of the City of Barrie to adopt an amendment to the Official Plan (O.P.A. #42)

WHEREAS, Section 21 of The Planning Act, R.S.O., 1990 Chapter P.13 authorizes councils to initiate an amendment to or repeal of any official plan that applies to the municipality;

AND WHEREAS, by Motion 14-G-145 the Council of The Corporation of the City of Barrie deems it expedient to pass such a by-law to adopt an amendment to the City of Barrie Official Plan.

NOW THEREFORE, the Council of The Corporation of the City of Barrie enacts as follows:

- 1. **THAT** Amendment No. 42 to the Official Plan for the Barrie Planning Area attached to and forming part of this by-law, is hereby adopted.
- 2. **THAT** this By-law shall come into force and have effect immediately upon the final passing thereof.

READ a first and second time the 25th day of June 2014.

READ a third time and finally passed this 25th day of June 2014.

THE CORPORATION OF THE CITY OF BARRIE

MAYOR – J.R. LEHMAN

CITY CLERK – DAWN A. MCALPINE

AMENDMENT NO. 42 TO THE CITY OF BARRIE OFFICIAL PLAN

OFFICIAL PLAN

FOR THE

CITY OF BARRIE

Amendment No. 42

Amendment No. 42 to the City of Barrie Official Plan was prepared by the Barrie General Committee and was recommended to the Council of the City of Barrie under the provisions of the Planning Act, on the ____ day of _____, 2014.

Мауог

City Clerk

This amendment was adopted by the Corporation of the City of Barrie by By-law No. ____ in accordance with the provisions of the Planning Act, on the __ day of _____, 2014.

Mayor

City Clerk

Bill No. XXX

BY-LAW NUMBER 2014-XXX

A By-law of the Corporation of the City of Barrie to adopt an amendment to the Official Plan (O.P.A. No. 42).

WHEREAS, Section 21 of The Planning Act, R.S.O., 1990 Chapter P.13 authorizes Council to initiate an amendment to or repeal of any Official Plan that applies to the municipality;

AND WHEREAS, by Resolution 14-G-145, the Council of the Corporation of the City of Barrie deems it expedient to pass such a by-law to adopt an amendment to the City of Barrie Official Plan;

NOW THEREFORE, the Council of the Corporation of the City of Barrie enacts as follows:

1. Amendment No. 42 to the City of Barrie Official Plan attached to and forming part of this bylaw, is hereby adopted.

READ a first and second time this _____ day of _____, 2014.

READ a third time and finally passed this ____ day of _____, 2014.

THE CORPORATION OF THE CITY OF BARRIE

Mayor

Clerk

This Amendment No. 42 to the Official Plan for the City of Barrie which has been recommended by the Barrie General Committee and adopted by the Council of the Corporation of the City of Barrie, is hereby approved in accordance with the Planning Act as Amendment No. 42 to the City of Barrie Official Plan.

Date

City Clerk

AMENDMENT NO. 42

TABLE OF CONTENTS

INTRODUCTION	1
PART A – THE PREAMBLE	2
Purpose	
Location	2
Basis	2
PART B – THE AMENDMENT	3
Details of the Amendment	3
Implementation	3
Interpretation	3
PART C - THE APPENDIX	6

AMENDMENT NO. 42 TO THE CITY OF BARRIE OFFICIAL PLAN

INTRODUCTION

PART A - THE PREAMBLE does not constitute part of this amendment.

PART B - THE AMENDMENT, consisting of the following text and map constitutes Amendment No. 42 to the City of Barrie Official Plan.

Also attached is **PART C - THE APPENDIX**, which does not constitute part of this amendment. This appendix contains the Public Meeting Minutes, Staff Report, and the Council Resolution associated with this amendment.

PART A - THE PREAMBLE

PURPOSE

The purpose of this amendment is to amend Schedule A of the Official Plan of the City of Barrie. The subject lands are to be redesignated from Residential to Major Institutional to facilitate the use of the property as a parking lot for Royal Victoria Regional Health Centre (RVH) staff. The blocks intended to be redesignated from Residential to Major Institutional include only the 27 Gallie Court/135 Dunsmore Lane (north block) and the city owned land, 139 Dunsmore Lane. The south block, 145 Dunsmore Lane, is currently designated Major Institutional.

LOCATION

The subject lands are located at the south end of Gallie Court between Gallie Court and Dunsmore Lane to the east. The property intended for parking lots is legally identified as Blocks 13 & 14 on Registered Plan 51M-689 and known municipally as 27 Gallie Court/135 Dunsmore Lane (north block) and 145 Dunsmore Lane (south block). The properties are a total size of approximately 1.27 hectares. A City owned block for a sanitary sewer line, known legally as Blocks 353 on Registered Plan 51M-689 and municipally as 139 Dunsmore Lane, separates the two parcels and acts as a pedestrian connection between Dunsmore Lane and Gallie Court.

BASIS

The proposed Amendment is consistent with the policies of the Provincial Policy Statement (PPS) 2014 and the Growth Plan. The PPS identifies that municipalities should encourage environmental health and social well-being, as well as providing employment opportunities. And the Growth Plan has similar policies to encourage a complete community. The Royal Victoria Regional Health Centre (RVH) is a substantial employer in the City of Barrie and provides health care on the regional scale.

As the lands are owned by RVH, redesignation of 27 Gallie Court/135 Dunsmore Lane to Major Institutional will clearly identify that the property is part of the hospital and not intended for a residential type use. Staff parking has been identified as the need for the hospital to free up more public parking closer to the atrium entrance.

The development of a stand-alone parking lot is not permitted in either of the existing zones for the subject parcels. This will be addressed through an implementing Zoning By-law. Both the Residential Multiple Second Density Zone (RM2) and Major Institutional (I-M) zone require the principle use for the proposed parking to be established on the property. In this case, the subject lands are separated from RVH by Gallie Court which is a municipal roadway. The parcels are also split from each other by a parcel of land owned by the City for a sanitary sewer line.

The main access for both parking lots will be from the north block known as 27 Gallie Court/135 Dunsmore Lane. RVH staff will need to cross the City owned property known as 139 Dunsmore Lane to access the proposed parking lot on the south block known as 145 Dunsmore Lane.

PART B - THE AMENDMENT

DETAILS OF THE AMENDMENT

The Official Plan is amended by altering as follows:

Schedule A – Land Use Plan is hereby amended by amended by redesignating certain lands described as 27 Gallie Court/135 Dunsmore Lane and 139 Dunsmore Lane in the City of Barrie as shown on Schedule A of the Amendment from Residential to Major Institutional.


All other policies of the Official Plan as amended shall apply.

IMPLEMENTATION

An implementing Zoning By-law is proposed to change the zoning from Residential Multiple (RM2) (SP-342) and Major Institutional (I-M) to Major Institutional with special provisions (I-M) (SP) to permit a parking lot use for Royal Victoria Regional Health Centre (RVH) staff. The project is also subject to Site Plan Control.

INTERPRETATION

The provision of the Official Plan, as amended from time to time, shall apply in regard to this Amendment.



PART C -- THE APPENDIX

PART C - THE APPENDIX

TABLE OF CONTENTS

Page

MINUTES OF THE GENERAL COMMITTEE PUBLIC MEETING.	7
STAFF REPORT	9
COUNCIL RESOLUTION	7

Minutes of the General Committee Public Meeting

The City of BARRIE

City Clerk's Office COUNCIL DIRECTION MEMORANDUM

TO: Director of Planning - note

FROM: Dawn McAlpine, City Clerk

DATE APPROVED BY COUNCIL: April 28, 2014

14-G-094 APPLICATION FOR AN OFFICIAL PLAN AMENDMENT AND AMENDMENT TO THE ZONING BY-LAW - ROYAL VICTORIA REGIONAL HEALTH CENTRE - 27 GALLIE COURT AND 145 DUNSMORE LANE, BARRIE (WARD 1)

Ms. Shelley Ditty, Vice-President, Planning and Support Services of the Royal Victoria Regional Health Centre (RVH), thanked Council for its financial support of the RVH expansion project. She noted that the project was completed on time and under budget and detailed its scope including additional beds and the provision of a cancer care centre. Ms. Ditty observed that the expansion also resulted in a recruitment of 600 new employees and growing increasing patient volume, which has made parking at RVH challenging. She indicated that the purpose of the application is to request a zoning amendment to facilitate 300 additional parking spaces for RVH staff on the east side of Gallie Court. Ms. Ditty commented that RVH is intending to enhance the space by adding new plantings, landscape buffering and lighting along the path, while minimizing the impact on the environment.

Ms. Heidi Hanson of Hanson & Jung Architects provided an image of the proposed hospital campus parking plan. She highlighted that the proposed use for the property on the east side of Gallie Court is to provide staff parking between the hours of 6:00 a.m. to 6:00 p.m., with no public access. Ms. Hanson commented that existing parking spaces would be made available to patients and their families. She displayed photos of the subject lands from various view sheds to provide site context. Ms. Hanson noted that the various consultants were involved in the project to ensure protection of wetlands and to minimize any impact of additional traffic, noise, and lighting on the existing neighbourhoods. She reviewed the proposed measures to mitigate the impact on the wetlands and neighbours in the surrounding area.

In closing, Ms. Hanson noted that discussions with the Nottawasaga Valley Conservation Authority will continue to gain an understanding of the extent of the wetland. She advised that plan has been updated to address some of the concerns of the Authority which will likely reduce the number of parking spots.

PUBLIC COMMENTS

1. **Mr. Brandan Partridge, 125 Dunsmore Lane** raised concerns related to the location of the snow storage on the subject site and flooding of his property. He also noted that the existing fence is six feet tall, but begins one foot off of the lawn, resulting in garbage and debris blowing under it. Mr. Partridge commented on his experiences with the existing construction contractor works on the subject site and the damage from the resulting vibration within his house.

Ms. Hanson responded to the enquiry related to the location of snow storage.

Members of General Committee asked a number of questions and received responses from the representatives of the applicant.

WRITTEN CORRESPONDENCE

- 1. Correspondence from the Nottawasaga Valley Conservation Authority, dated April 8, 2014.
- 2. Correspondence from the Nottawasaga Valley Conservation Authority, dated April 11, 2014.

Staff Report

The City of BARRIE	STAFF REPORT PLN017-14 Page: 1 May 26, 2014 File: D09-0PA42 & D14-1572
то:	GENERAL COMMITTEE
SUBJECT:	APPLICATIONS TO PERMIT AN OFFICIAL PLAN AMENDMENT FROM RESIDENTIAL TO MAJOR INSTITUTIONAL AND A CHANGE IN ZONING FROM RESIDENTIAL MULTIPLE (RM2)(SP-342) AND MAJOR INSTITUTIONAL (I-M) TO MAJOR INSTITUTIONAL WITH SPECIAL PROVISIONS (I-M)(SP) TO PERMIT A PARKING LOT ON 27 GALLIE COURT/135 DUNSMORE LANE AND 145 DUNSMORE LANE FOR ROYAL VICTORIA HOSPITAL
WARD:	1
PREPARED BY AND KEY CONTACT:	C. TERRY, M.C.I.P., R.P.P. SENIOR DEVELOPMENT PLANNER, EXT. #4430
SUBMITTED BY:	S. NAYLOR, MES, M.C.I.P., R.P.P. DIRECTOR OF PLANNING SERVICES MUL
GENERAL MANAGER APPROVAL:	K. BRADLEY, B.A., M.L.A. ACTING GENERAL MANAGER OF INFRASTRUCTURE & GROWTH MANAGEMENT
CHIEF ADMINISTRATIVE OFFICER APPROVAL:	C. LADD, CHIEF ADMINISTRATIVE OFFICER

RECOMMENDED MOTION

- That the Official Plan Amendment Application submitted by Hanson + Jung Architects Inc. on behalf of the Royal Victoria Hospital to change the Official Plan designation on the property municipally known as 27 Gallie Court/135 Dunsmore Lane from Residential to Major Institutional be approved (D09-OPA042).
- 2. That the Zoning By-law Amendment Application submitted by Hanson + Jung Architects Inc. on behalf of Royal Victoria Hospital to rezone the property municipally known as 27 Gallie Court/135 Dunsmore Lane from Residential Multiple Second Density with Special Provisions (RM2)(SP-342), and the property municipally known as 145 Dunsmore Lane from Major Institutional (I-M), to Major Institutional with Special Provisions (I-M)(SP) be approved (D14-1572).
- 3. That the following Special Provisions (SP) be referenced in the implementing Zoning By-law:
 - a) The permitted use is only for a parking lot in association with the Royal Victoria Hospital;
 - b) Table 8.3, development standards in the Institutional Zone, does not apply to the parking lot use.
- 4. That the Official Plan designation and Zoning By-law Amendment referred to in paragraphs 1 and 2 above, if approved, be applied to the City owned property municipally known as 139 Dunsmore Lane.
- 5. That no further public notice is required in accordance with Section 34(17) of the Planning Act.

Page 9



STAFF REPORT PLN017-14 May 26, 2014

Page: 2 File: D09-OPA42 & D14-1572

PURPOSE & BACKGROUND

Report Overview

- 6. The purpose of this staff report is to recommend that the property municipally known as 27 Gallie Court/135 Dunsmore Lane be redesignated and rezoned, and the property municipally known as 145 Dunsmore Lane be rezoned, to permit a parking lot use in association with the Royal Victoria Hospital (RVH). Combined, the parking lots would have approximately 321 parking spaces that are intended for RVH staff.
- 7. The property municipally known as 27 Gallie Court/135 Dunsmore Lane is currently designated Residential and zoned Residential Multiple Second Density with Special Provisions (RM2)(SP-342) to permit a short term stay hostel associated with RVH. The applications propose the redesignation of the property to Major Institutional and rezoning to Major Institutional with Special Provisions (I-M)(SP) to permit a parking lot use for approximately 214 spaces with access from Gallie Court.
- 8. The property municipality known as 145 Dunsmore Lane is currently designated and zoned Major Institutional however requires a rezoning to add the Special Provision (SP) to permit a parking lot use with approximately 107 spaces. An easement across the City owned lands will be required to access this property from the proposed parking lot at 27 Gallie Court/135 Dunsmore Lane. This property is also directly adjacent the Georgian College Wetland feature.

Location

9. The subject lands are located at the south end of Gallie Court between Gallie Court and Dunsmore Lane to the east. The property is legally identified as Blocks 13 & 14 on Registered Plan 51M-689 and known municipally as 27 Gallie Court/135 Dunsmore Lane (north block) and 145 Dunsmore Lane (south block). The properties are a total size of approximately 1.27 hectares. A City owned block for a sanitary sewer line, known municipally as 139 Dunsmore Lane, separates the two parcels and acts as a pedestrian connection between Dunsmore Lane and Gallie Court.

Surrounding Land Uses

North

Parking lot, Quarry Ridge Business Park, Quarry Ridge Road.

East

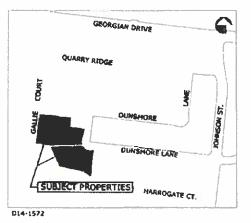
Dunsmore Lane, townhouses fronting on Dunsmore Lane, Dunsmore Park.

South

Georgian College Wetland and Environmental Protection area.

West

Gallie Court and Royal Victoria Hospital.





STAFF REPORT PLN017-14 May 26, 2014

Page: 3 File: D09-OPA42 & D14-1572

Background

- 10. The property known as 27 Gallie Court/135 Dunsmore Lane is designated as Residential in the Official Plan (Appendix "A") and zoned RM2 (SP-342) to permit a short term stay hostel in association with Royal Victoria Hospital (Appendix "B"). The permissions for this land use were established in 2004 through previous applications submitted in coordination with Georgian College (Zoning By-law 2004-346). Although not specifically intended for the subject site, it should be noted that a short term stay hostel (Rotary Place) has been incorporated into RVH at a different location.
- 11. The property known as 145 Dunsmore Lane is designated and zoned as Major Institutional however the proposed parking lots are separated from RVH by Gallie Court which is a municipal roadway. The parcels are also split from each other by a block of land owned by the City for sanitary sewer service as well as a portion of the Georgian College Wetland to the south that is owned by the City. A stand-alone parking lot use is not permitted in the existing zoning for either parcel.
- 12. Reports submitted in support of this application include:
 - a) Planning Justification Report (D.C.Slade Consultants Inc., March 2014)
 - b) Preliminary Scoped Environmental Impact Study (Beacon Environmental, March 6, 2014)
 - c) Traffic Memorandum (BA Consulting Group Ltd., September 18, 2007)

Public Consultation

- 13. A Public Meeting was held on April 14, 2014, in accordance with the provisions of the Planning Act. The comments voiced by the public and through correspondence received by the City and Ward Councillor are summarized as follows, with a brief response from staff:
 - a) Protection for the Georgian College Wetland

City staff, representatives for RVH, and staff from the Nottawasaga Conservation Authority are working cooperatively to identify the boundary of the wetland to ensure that the portion of the parking lot that is adjacent the wetland is developed with appropriate buffering and mitigation measures. The detailed environmental investigation and any modification necessary to protect the wetland feature will be completed through the Site Plan Control process.

b) Snow storage and fencing

City staff and representatives for RVH will further investigate alternative options for snow storage on the site in recognition of the concerns raised by the neighbouring resident(s) on Dunsmore Lane. Fencing for the perimeter of the property will also be evaluated and retrofitted as necessary in recognition of the adjacent residential land use and the parking lot becoming a permanent use.

Departmental and Agency Comments

14. The standard circulation for review of Planning Act applications was undertaken by Planning Services. The comments from City staff and external agencies as applicable are summarized in the following section.



STAFF REPORT PLN017-14 May 26, 2014

Page: 4 File: D09-OPA42 & D14-1572

- 15. Engineering: Staff have identified that the detailed engineering and site design will be further analysed through the Site Plan application. The primary issues to be addressed in the Site Plan Control process are listed in section 23 of this report and include such items as stormwater management, traffic and pedestrian movement, and the crossing and maintenance of City owned lands.
- 16. Nottawasaga Valley Conservation Authority (NVCA): As noted above, staff from the City, NVCA, and representatives of RVH are working cooperatively to identify the wetland boundary and fulfil the regulated requirements of NVCA. The protection of the wetland feature as well as any buffering and mitigation measures will be implemented through the detailed design stage at Site Plan application. At the time of writing this report, a meeting to stake the wetland boundary was scheduled for May 22, 2014.

ANALYSIS

Provincial Policy

17. The Provincial Policy Statement (2014) identifies that municipalities should encourage environmental health and social well being as well as provide employment opportunities. The Growth Plan has similar policies to encourage a complete community. The Royal Victoria Hospital (RVH) is a substantial employer in the City of Barrie and provides health care on a regional scale. It is staff's opinion that the expansion of the Major Institutional use is in conformity with Provincial Policy.

Official Plan Policy

- 18. The lands subject to the Official Plan Amendment application, 27 Gallie Court/135 Dunsmore Lane, are currently designated as Residential. As the lands are owned and being utilized for uses associated with RVH, staff have identified that a redesignation to Major Institutional would better reflect the intended use of the site for a parking area. The Major Institutional designation will clearly identify that the property is part of the hospital and not intended for a residential type use. Staff will review the detailed site design in accordance with Official Plan policy for Major Institutional uses which include the need for visual screening, planting and/or fencing to minimize the adverse effects between institutional and residential uses.
- 19. The previous Official Plan and Zoning approvals involved the development of a parking area on the Georgian College Wetland feature. There are specific policies in the Official Plan that require that a master stormwater management plan be prepared prior to permitting this use to occur. The applications currently submitted are adjacent the wetland and would not apply. It should be noted however, that stormwater management and the protection of the wetland feature are being considered by City staff, NVCA and the applicant through the background information submitted to date. Staff are confident that the policies of the City's Official Plan, including but not limited to stormwater management and development adjacent a natural heritage feature, can be implemented through the detailed engineering and site design submitted with the Site Plan application.

Zoning By-law

20. The development of a stand-alone parking lot is not permitted in either of the existing zones for the subject parcels. Both the RM2 and I-M zone require the principle use to be established on the property. In this case, as noted above, the subject lands are separated from RVH by Gallie Court which is a municipal roadway. The parcels are also split from each other by a parcel of land owned by the City for a sanitary sewer line, as well as a portion of the Georgian College Wetland owned by the City to the south. As part of the parking lot development, RVH will need to cross the City owned property known as 139 Dunsmore Lane to access the proposed parking lot



Page: 5 STAFF REPORT PLN017-14 File: May 26; 2014

D09-OPA42 & D14-1572

on the property known as 145 Dunsmore Lane. The main access for both parking lots will be from the property known as 27 Gallie Court/135 Dunsmore Lane.

- 21. The applicant has Identified that the intended use for these lands is for a permanent parking area for staff of RVH. This use has been considered and recommended for approval by staff as a Special Provision to the Major Institutional zone. Therefore both parcels would have the base zoning of Major Institutional to represent that the lands are associated with RVH. The detailed design and infrastructure requirements will be implemented through the Site Plan Control process.
- 22. As part of the site specific zoning for each of the land parcels, staff have also recommended that the parking lot be exempt from meeting the standard provisions of the Zoning By-law for the Major Institutional use as identified in Table 8.3. The parcels do not meet the frontage requirements for the zone and the remaining standards of this Table are largely intended for the development of buildings on the site. Staff will work with the applicant to ensure that the detailed site design includes all other applicable standards of the By-law including the provision of landscaping, and the appropriate buffers and fencing for the parking lot use adjacent to the existing residential dwellings.

Site Plan Control

- 23. If approved, the development of each of the properties for a parking lot use will be subject to Site Plan Control. The Site Plan process will involve, but not be limited to, an examination of the following:
 - a) Wetland boundary, buffering and mitigation;
 - b) Stormwater management;
 - c) Pedestrian safety, accessibility and traffic movement;
 - d) Fencing, lighting and landscaping requirements;
 - e) Snow storage and removal; and
 - Ð Easement and maintenance plans for the crossing and use of City owned lands.

139 Dunsmore Lane

- 24. The property municipally identified as 139 Dunsmore Lane is owned by the City for the primary purpose of supporting a sanitary sewer line. Through the previous Official Plan Amendment and Zoning By-law applications, the City's property has also been shown as Residential in the Official Plan and is zoned RM2 (SP-342) in By-law 2004-346. The existing designation and zone for the City owned lands does not impede the use of the property for municipal services, however it is recommended that the proposed amendments to the land use schedules in the Official Plan and Zoning By-law reflect the new proposed land use for the adjacent parcels. Staff have included this request as part of the recommendations included in Staff Report PLN017-14.
- 25 As noted above, part of the parking lot development will need to cross the City owned property known as 139 Dunsmore Lane to access the proposed parking lot on the property known as 145 Dunsmore Lane. RVH will need an easement across the City owned lands to provide access to the proposed parking lot; in addition negotiations are taking place between the City and RVH to ensure that the appropriate surfacing, maintenance and safety measures are in place for pedestrian movement on the City owned lands.



STAFF REPORT PLN017-14 Pag May 26, 2014 File D05 D14

Page: 6 File: D09-OPA42 & D14-1572

ENVIRONMENTAL MATTERS

- 26. The following environmental matters have been considered in the development of the recommendation:
 - a) The protection and buffering of the Georgian College Wetland.

ALTERNATIVES

- 27. The following alternatives are available for consideration by General Committee:
 - Alternative #1 General Committee could maintain the existing Official Plan designation for 27 Gallie/135 Dunsmore Lane as Residential and the zoning as Residential Multiple Second Density [RM2 (SP-342)] with Special Provision for a short term stay hostel in association with RVH.

This alternative is not recommended. The Royal Victoria Hospital has indicated that the demand for staff parking has increased due to the recent expansion. The existing Residential designation and RM2 (SP-342) zone do not reflect the land use required to service the current needs of the hospital.

<u>Alternative #2</u> General Committee could deny the proposed rezoning of the property known as 145 Dunsmore Lane to permit parking as a stand-alone use in association with the Royal Victoria Hospital.

This alternative is not recommended. The Royal Victoria Hospital has indicated that the demand for staff parking has increased due to the recent expansion and further, that this staff parking will make spaces available closer to the main entrance for the public to access the hospital.

FINANCIAL

28. As both parcels are currently vacant and do not propose the addition of any buildings, there are no financial implications for the Corporation resulting from the proposed recommendation.

LINKAGE TO 2010-2014 COUNCIL STRATEGIC PLAN

29. The recommendations included in this Staff Report are not specifically related to the goals identified in the 2010-2014 City Council Strategic Plan.

Attachments: Appendix "A" - Proposed Official Plan Amendment Appendix "B" - Proposed Zoning By-law Amendment




STAFF REPORT PLN017-14 May 26, 2014

Page: 7 File: D09-OPA42 & D14-1572

APPENDIX "A"

Proposed Official Plan Amendment



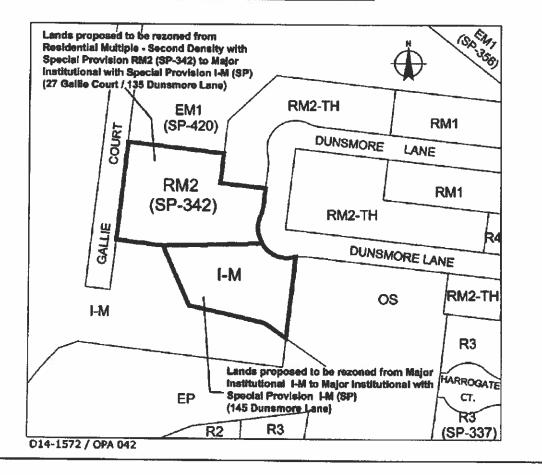


STAFF REPORT PLN017-14 May 26, 2014

Page: 8 File: D09-OPA42 & D14-1572

APPENDIX "B"

Proposed Zoning By-law Amendment



Council Resolution The City of BARRIE

City Clerk's Office COUNCIL DIRECTION MEMORANDUM

TO: Director of Legal Services – note Director of Planning Services – note / prepare OPA and Zoning maps / advise Director of Engineering – note Director of Transit and Facilities - note City Clerk – Tammie - note

FROM: Dawn McAlpine, City Clerk

DATE APPROVED BY COUNCIL: June 2, 2014

- 14-G-145 APPLICATION TO PERMIT AN OFFICIAL PLAN AMENDMENT FROM RESIDENTIAL TO MAJOR INSTITUTIONAL AND A CHANGE IN ZONING FROM RESIDENTIAL MULTIPLE (RM2)(SP-342) AND MAJOR INSTITUTIONAL (I-M) TO MAJOR INSTITUTIONAL WITH SPECIAL PROVISIONS (I-M)(SP) TO PERMIT A PARKING LOT ON 27 GALLIE COURT/135 DUNSMORE LANE AND 145 DUNSMORE LANE FOR ROYAL VICTORIA HOSPITAL (WARD 1)
 - 1. That the Official Plan Amendment Application submitted by Hanson + Jung Architects Inc. on behalf of the Royal Victoria Hospital to change the Official Plan designation on the property municipally known as 27 Gallie Court/135 Dunsmore Lane from Residential to Major Institutional be approved (D09-OPA042).
 - 2. That the Zoning By-law Amendment Application submitted by Hanson + Jung Architects Inc. on behalf of Royal Victoria Hospital to rezone the property municipally known as 27 Gallie Court/135 Dunsmore Lane from Residential Multiple Second Density with Special Provisions (RM2)(SP-342), and the property municipally known as 145 Dunsmore Lane from Major Institutional (I-M), to Major Institutional with Special Provisions (I-M)(SP) be approved (D14-1572).
 - 3. That the following Special Provisions (SP) be referenced in the implementing Zoning By-law:
 - a) The permitted use is only for a parking lot in association with the Royal Victoria Hospital; and
 - b) Table 8.3, development standards in the Institutional Zone, does not apply to the parking lot use.
 - 4. That the Official Plan designation and Zoning By-law Amendment referred to in paragraphs 1 and 2 above, if approved, be applied to the City owned property municipally known as 139 Dunsmore Lane.
 - 5. That no further public notice is required in accordance with Section 34(17) of the Planning Act. (PLN017-14) (File: D09-OPA42 and D14-1572)

Page 17