

TO:	MAYOR J. LEHMAN AND MEMBERS OF COUNCIL	
FROM:	JENNIFER ROBERTS, SUPERVISOR OF GIS	
NOTED:	M. BANFIELD, RPP, DIRECTOR OF DEVELOPMENT SERVICES	
	A. MILLER, RPP, GENERAL MANAGER OF INFRASTRUCTURE AND GROWTH MANAGEMENT	
	M. PROWSE, CHIEF ADMINISTRATIVE OFFICER	
RE:	GROWTH REPORT 2019	
DATE:	SEPTEMBER 14, 2020	

The purpose of this memorandum is to provide members of Council with the attached 2019 Growth Report, summarizing City-wide development and community building activities during 2019.

The infographic style report was developed to provide meaningful metrics to demonstrate the City's Growth and Development over the past year.

Key metrics were captured at 4 stages through the Development and Community Building Process:

- 1. **Land Use** Planning for the future, changes to land use designations to support growth through Zoning By-law and Official Plan Amendments.
- 2. **Development Approvals** Units and Infrastructure approved through Subdivisions and Site Plans.
- 3. **Construction** Shovels in the Ground, new infrastructure and units being built.
- 4. **Complete Communities** New houses and new residents. At this time, the City is providing new services and welcoming new residents to our community.

The intent is to produce the Growth Report annually, summarizing the annual development activities and monitoring our progress.

An overview of the report will be presented to the Planning Committee on September 15, 2020.

For more information, please contact Michelle Banfield, Director of Development Services at ext. 5466 <u>Michelle.Banfield@barrie.ca</u>.



2019

GROWTH REPORT 2019

Land Use Development Approvals Construction Complete Communities

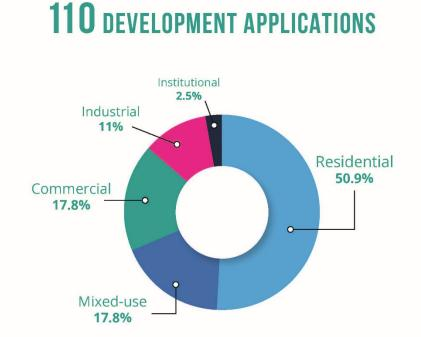




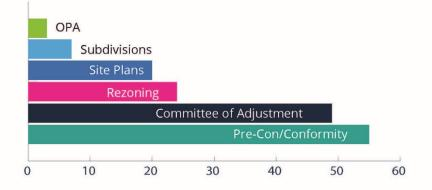
2019

Planning for the future

AND USE

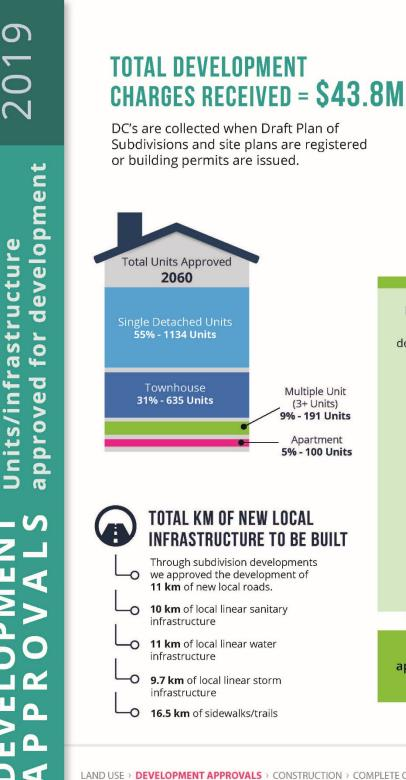


APPLICATIONS RECEIVED BY TYPE











Parkland 0.4 ha

Environmental Protection Lands/Natural **Heritage Space** 9.4 ha

> **Open Space** 0.2 ha

DID YOU KNOW?

10 Hectares is approximately the size of 17 football fields.






2019

Shovels in the ground **ONSTRUCTION**

TOTAL NUMBER OF BUILDING PERMITS ISSUED = **1652**



\$175 MILLION Value of Residential Permits Issued.











Annual 1.8% increase anticipated to meet 2031 Growth Plan targets *2016 Population Census **Growth Plan Population Projections

		Percentage of assessment base (%)	Value (\$)
e usehold ints for	Residential	72.48%	\$170,297,556
9 vs 2018 nged by	Commercial property class	15.35%	\$35,158,751
itional seholds*	Industrial	2.04%	\$4,868,459
	property class	The remaining 10% of the assessment base include managed forested areas and pipeline lands	

UPDATE ON PARKS

- 3 Approved Parks to be built
- 2 Assumed/End of General Maintenance Parks
- 8 Improved/Re-Developed Parks



21 Industrial / Commercial / Institutional

134 Residential

* The creation of secondary suite households do not require the creation of a separate water billing account.

